# Appendix A Sustainable Urban Mobility Plan

### NOTE:

All drawings and images shown are conceptual only, subject to further development and alterations.

Additional routes design will be added to this live document to supplement what is illustrated enclosed.





### **Cycle Route Area Zones**

Full Route





Route 2 Glacis Road Route 3 Waterport Road Route 4 Varyl Begg, Gib V, Evacuation Roundabout Harbour Views Road.

Route 5
Europort Avenue,
Europort

Route 6 Queensway Route 7
Bishop Caruana,
Mid harbours
Kings Warf,
Waterfront,
Queensway South

Route 8 Trafalgar Gate/ Ragged Staff/ Rosia Road/ Saluting Battery

Route 9 – Camp Bay Road, Keightley Way, Europa Point Airport, Devils Tower Road

Eastside – Sir Herbert
Miles Road, Dudley Ward Tunnel,
Europa Advance Road

Fishmarket Lane
Chatham Counterguard



### Airport, Devils Tower Road – Route A

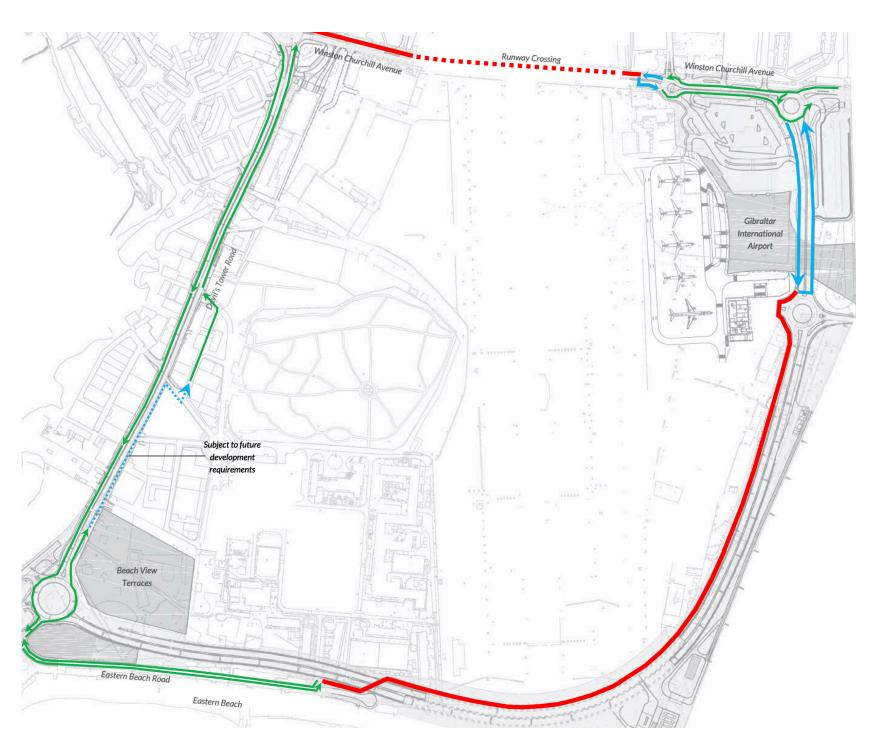
Route Under Further Design Consideration





### Airport , Devils Tower Road Cycle Route

Master Plan of Route



Segregated 2-way cycle lane

Segregated 1-way cycle lane

Shared roads with cycle marking and signs

3

1

2

3

4

5

6

7

3

9

### Cycle Route Area Zone - Route 1

Bayside Road - Main Route



Master Plan of Route



Master Plan – Close up Showing Entrance From South






Comparative Views - Phase 1 North Entrance



Existing View - Bayside Road



Initial Concept Montage – Bayside Road (Phase 1) Artist's Impression



Comparative Views – Phase 3 North Entrance



Existing View - Bayside Road




Initial Concept Montage – Bayside Road (Phase 3) Artist's Impression



Comparative Views – Phase 3 North Entrance Top Down View



Existing View - Bayside Road Entrance



Initial Concept Montage – Bayside Road Entrance (Phase 3, top down view)

\*Artist's Impression\*



Comparative Views – Phase 1 'Murga' Cafe



Existing View - Bayside Road



Initial Concept Montage – Bayside Road (Phase 1) Artist's Impression



Comparative Views – Phase 3 'Murga' Cafe



Existing View - Bayside Road



Initial Concept Montage – Bayside Road (Phase 3) Artist's Impression



Sustainable Urban Mobility Plan – 09.01.2023

Comparative Views – Phase 1 World Trade Center




Existing View - Bayside Road



Initial Concept Montage – Bayside Road (Phase 1) Artist's Impression



Comparative Views – Phase 3 World Trade Center



Existing View - Bayside Road



Initial Concept Montage – Bayside Road (Phase 3) Artist's Impression



Appendix A

Sustainable Urban Mobility Plan – 09.01.2023

1

1

2

3

4

5

6

7


8

9

Comparative Views – Phase 1 South Entrance



Existing View - Bayside Road



Initial Concept Montage – Bayside Road (Phase 1) Artist's Impression



Comparative Views – Phase 3 South Entrance



Existing View - Bayside Road



Initial Concept Montage – Bayside Road (Phase 3) Artist's Impression



Comparative Views – Phase 1 South Entrance



Existing View - Bayside Road



Initial Concept Montage – Bayside Road South Entrance (Phase 3 Option A) Artist's Impression



Comparative Views – Phase 3 South Entrance



Existing View - Bayside Road




Initial Concept Montage – Bayside Road South Entrance (Phase 3 Option B) Artist's Impression




### Cycle Route Area Zone – Route 2

Glacis Road - Main Route



Master Plan of Route



Master Plan of Route - Close ups showing public realm





### **Cycle Route Area Zone – Route 3**

Waterport Road - Main Route





3D Visual - Typical section of street (Option A)



3D Visual - Typical section of street (Option A)





3D Visual - Typical section of street (Option A)



3D Visual – Typical section of street (Option A)



3D Visual – Typical section of street (Option B)



3D Visual – Typical section of street (Option B)



3D Visual – Typical section of street (Option B)





3D Visual – Typical section of street (Option C)



3D Visual – Typical section of street (Option C)





3D Visual – Typical section of street (Option C)



### Waterport Cycle Route

Mons Calpe Mews Route



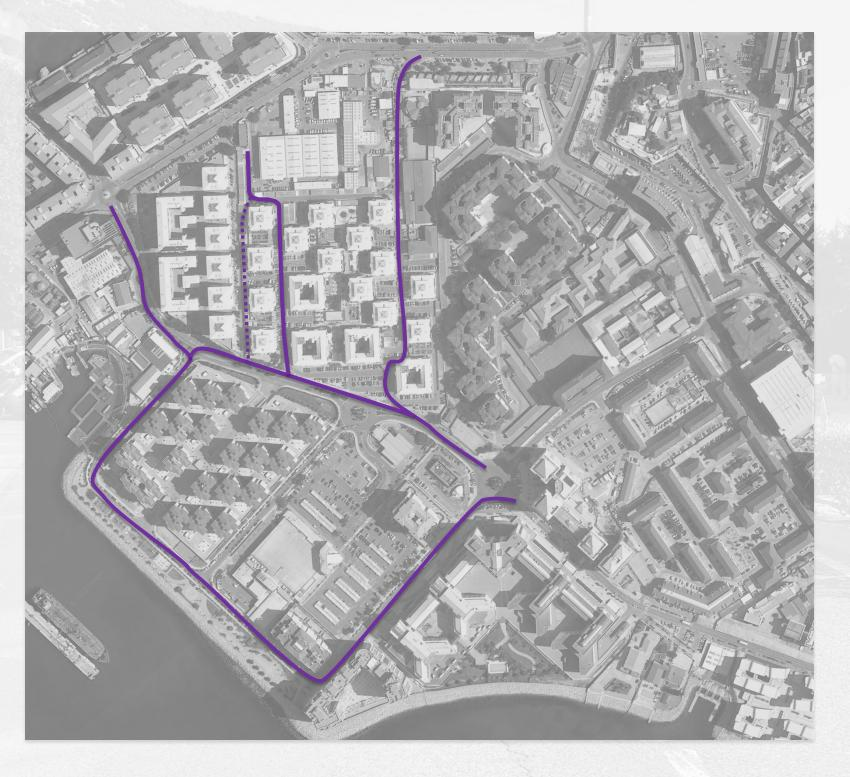
Existing View - Mons Calpe Mews



Initial Concept Montage– Mons Calpe Mews Artist's Impression

### Cycle Route Area Zone – Route 4

Varyll Begg Road, Evacuation Roundabout, Harbour Views Road - Main Route



### Waterport Cycle Route

Comparative Views – Phase 3 Varyll Begg Road



Existing View - Varyl Begg Road



Initial Concept Montage- Varyl Begg Road Artist's Impression

Varyl Begg / Gib V Route



Existing View - Varyl Begg/Gib V




Initial Concept Montage – Varyl Begg/Gib V Artist's Impression

# Europort Avenue (GASA) – Route 4 Master Plan of Route





### Harbour Views Road



Existing View - Harbour Views Road



Initial Concept Montage- Harbour Views Road (Phase 1) Artist's Impression



## Harbour Views Road



Existing View - Harbour Views Road




Initial Concept Montage – Harbour Views Road (Phase 2) Artist's Impression



### **Cycle Route Area Zone – Route 5**

Europort Avenue, Europort Area, Route
















Appendix A

3D Visual – Europort Road





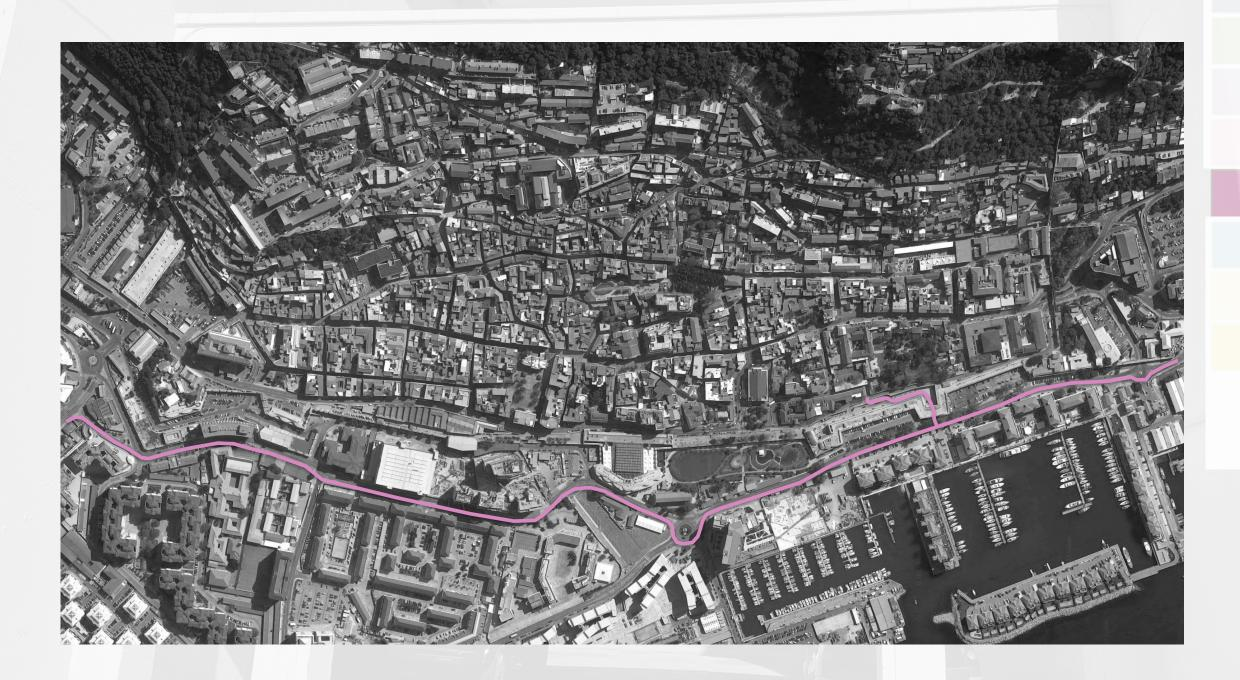
**NOTE:** All drawings and images shown are conceptual only, subject to further development and alterations.

3D Visual – Europort Road



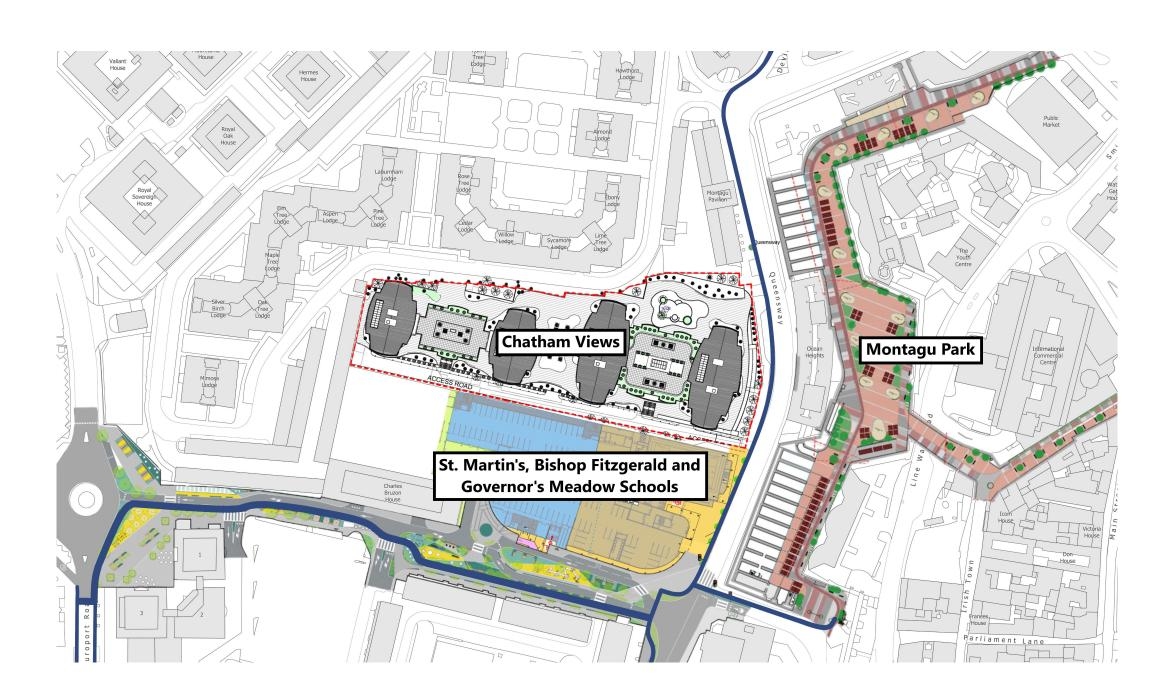
### Cycle Route Area Zone – Route 6

Queensway - Main Route



### Queensway Route

Masterplan of Route





3D Visual - Queensway / Chilton Court



### Cycle Route Area Zone – Route 7

Bishop Caruana / Kings' Wharf / Waterfront / Queensway South - Main Route




Appendix A

### Mid Harbour Route



Existing View - Mid Harbour



Initial Concept Montage – Mid Harbour Artist's Impression





Existing View - Kings Wharf

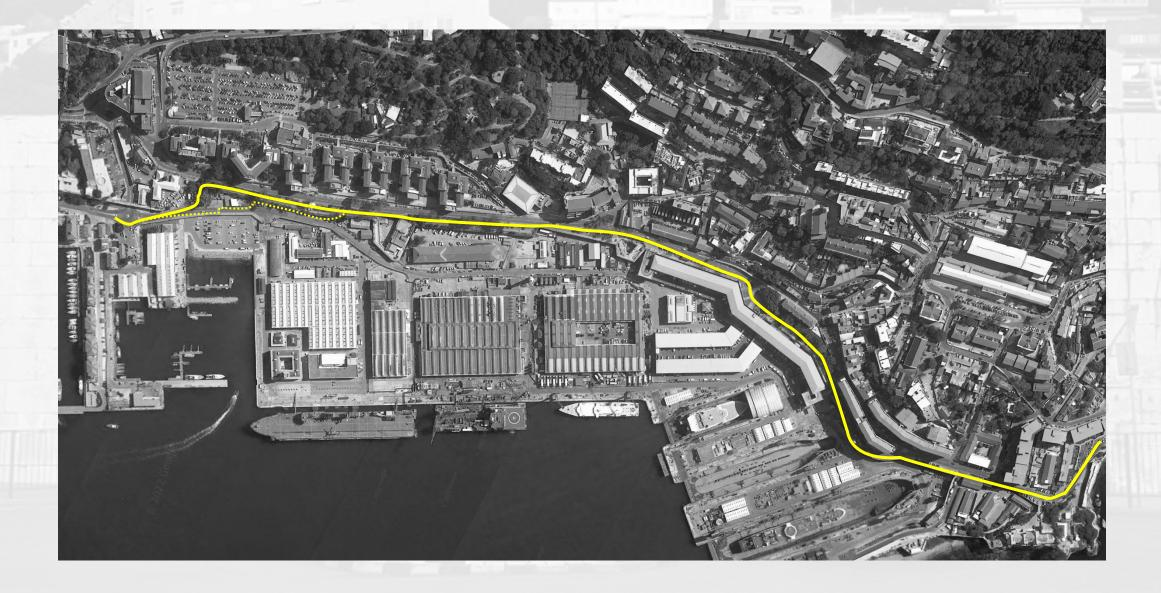


Initial Concept Montage – Kings Wharf Artist's Impression



### **Cycle Route Area Zone- Route 8**

Trafalgar Gate/ Ragged Staff/ Rosia Road/ Saluting Battery - Main Route





Existing condition








### Saluting Battery Ramped Route

Ramped Access to Saluting Battery (Option A)



Key Plan







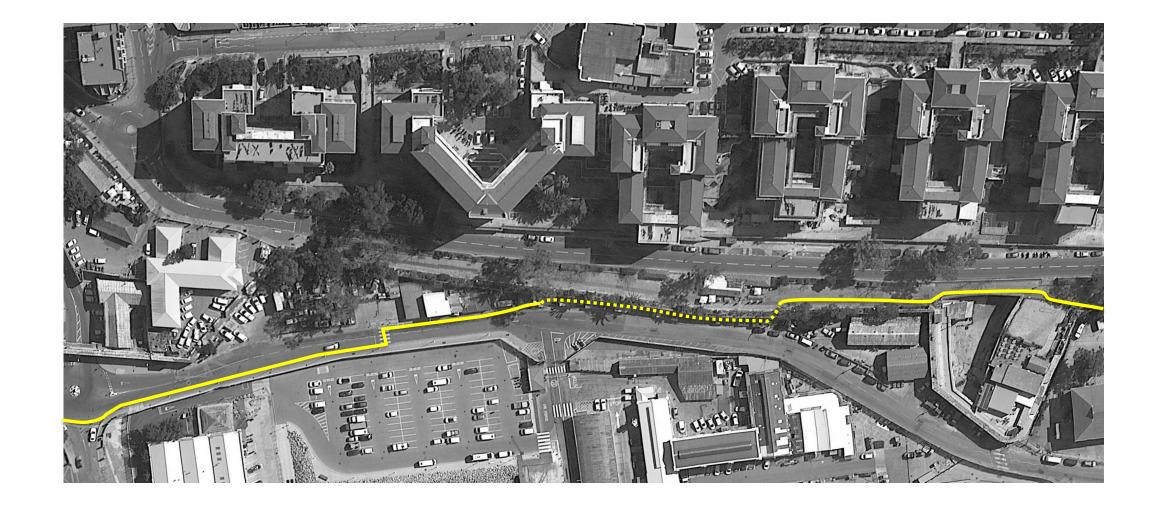
Reference Images of Bicycle & Pedestrian Ramps



Ramped Access to Saluting Battery (Option A)



Ramped Access to Saluting Battery (Option B)



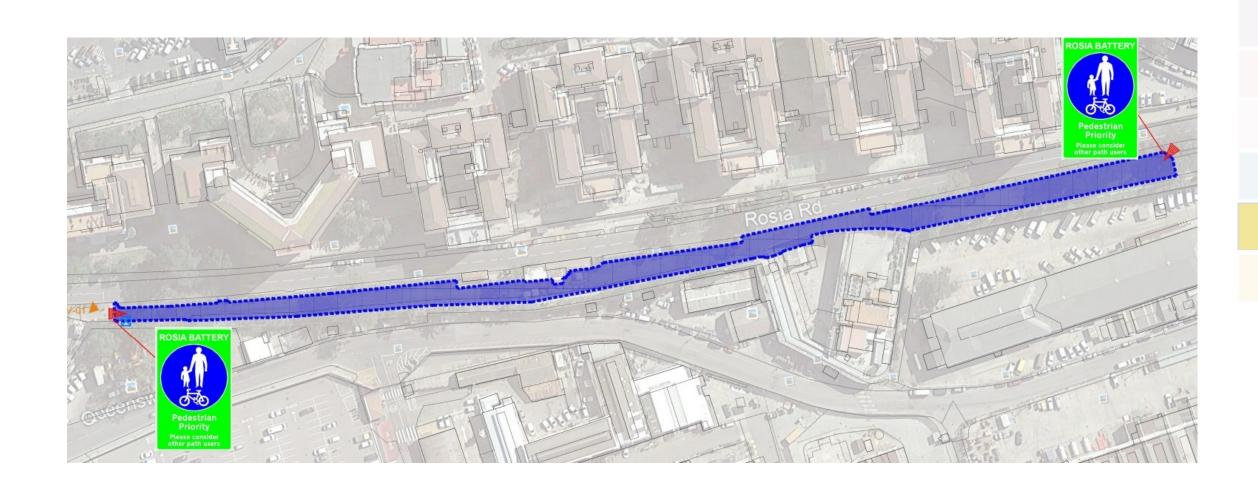


Ramped Access to Saluting Battery (Option B)



### Saluting Battery Ramped Route


Shared area



Comparative Views



Existing View - Saluting Battery




Initial Concept Montage – Saluting Battery Artist's Impression





Existing View - Rosia Road



Initial Concept Montage – Rosia Road (Phase 3)

Artist's Impression



### **Cycle Route Area Zone- Route 9**

Camp Bay Road, Keightley Way, Europa Point- Main Route





Existing View - Keightley Way



Initial Concept Montage – Keightley Way (Phase 1) Artist's Impression





Existing View - Keightley Way



Initial Concept Montage – Keightley Way (Phase 3) Artist's Impression

